BUNCOMBE COUNTY GREENWAYS AND TRAILS MASTER PLAN UPDATE

*Kinder *Greener *Smarter *Safer *Healthier




www.buncombecounty.org/connect

BUNCOMBE COUNTY PARKS GREENWAYS AND RECREATION SERVICES

CONNECTED TO PARTNERS

Planning Partners

- The City of Asheville
- The Town of Black Mountain
- The Town of Biltmore Forest
- The Town of Montreat
- The Town of Weaverville
- The Town of Woodfin
- The Blue Ridge Parkway
- The Metropolitan Planning Organization



Components of Plan

CONNECTIVITY	
MARKETING	
LAND ACQUISITION PLAN	-
MAINTENANCE PLAN	-
PROGRAMS & EDUCATION	7
RECREATION AND CULTURE	7
SAFETY	7
FUNDING STRATEGIES	









Relation to Buncombe County's Goals

Supports the goals of Buncombe County's

- Sustainability Plan
- Land Use Plan

Supports the Greenway Plans of:

- The City of Asheville
- The Town of Black Mt.
- The Town of Woodfin
- The Wilma Dykeman Riverway

Is in line with the Land of Sky Regional County of Government's

Blue Ridge Parkway Plan



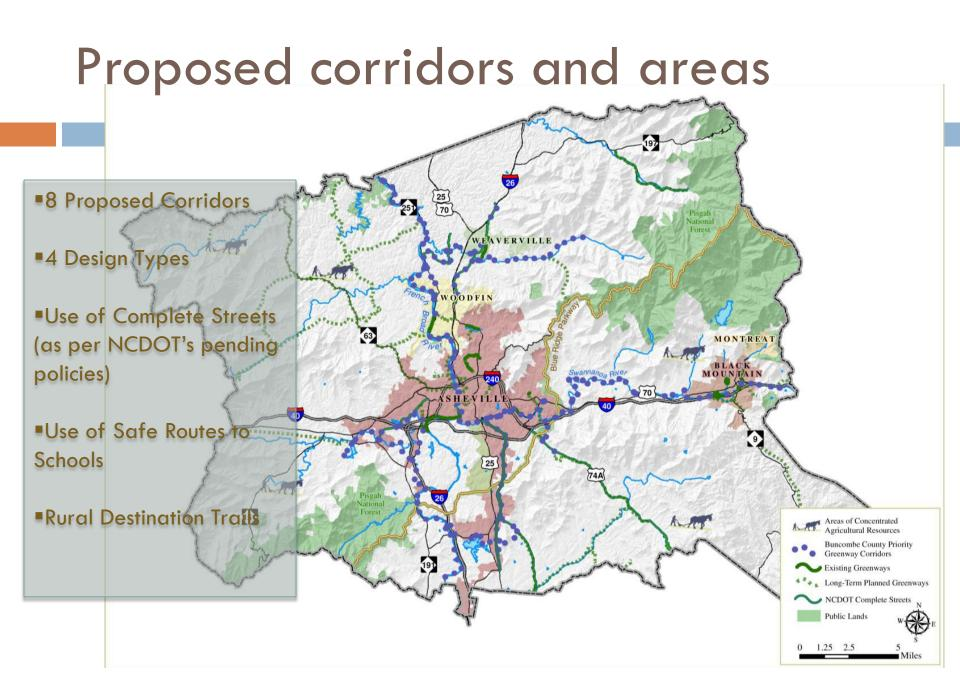


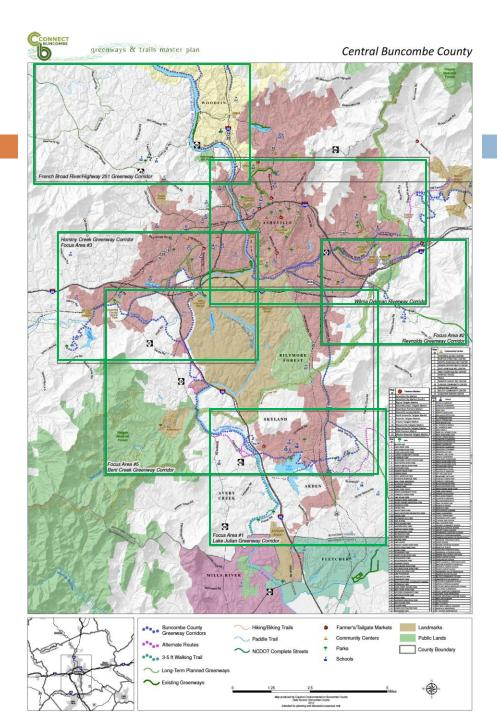
Outreach methods

2,600 Input Contacts


- Initial online survey
- 2 day Stakeholder Workshops
- 7 Preliminary Meetings
- 4 Intermediate Meetings
- Extensive Outreach at Public Events and Speaking Engagements
- The "Greenways Please" photo campaign





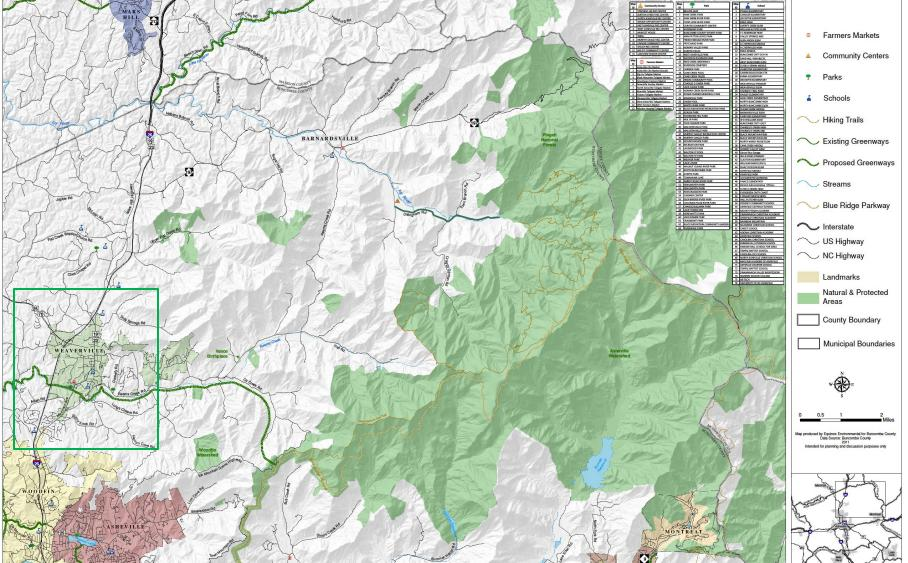


Central Buncombe



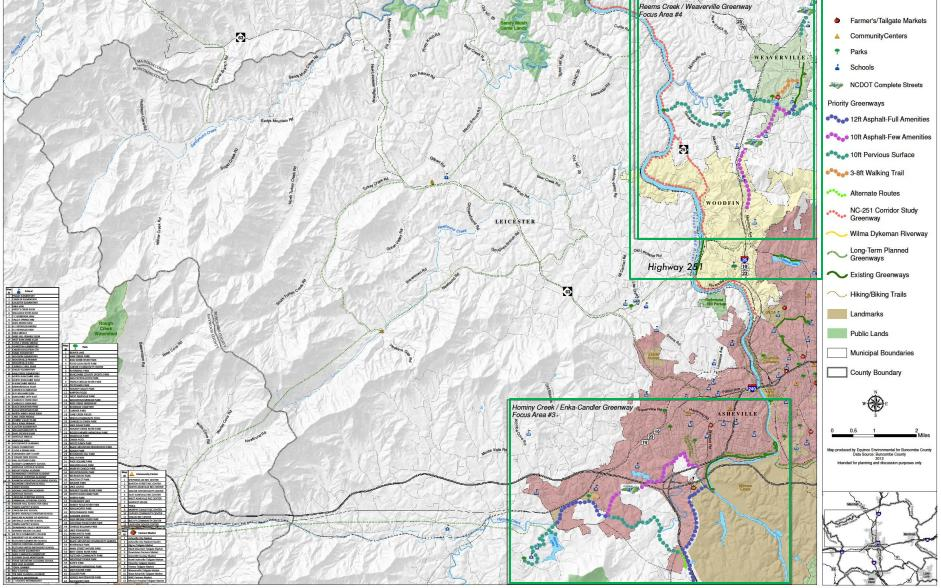


Northeast Buncombe County





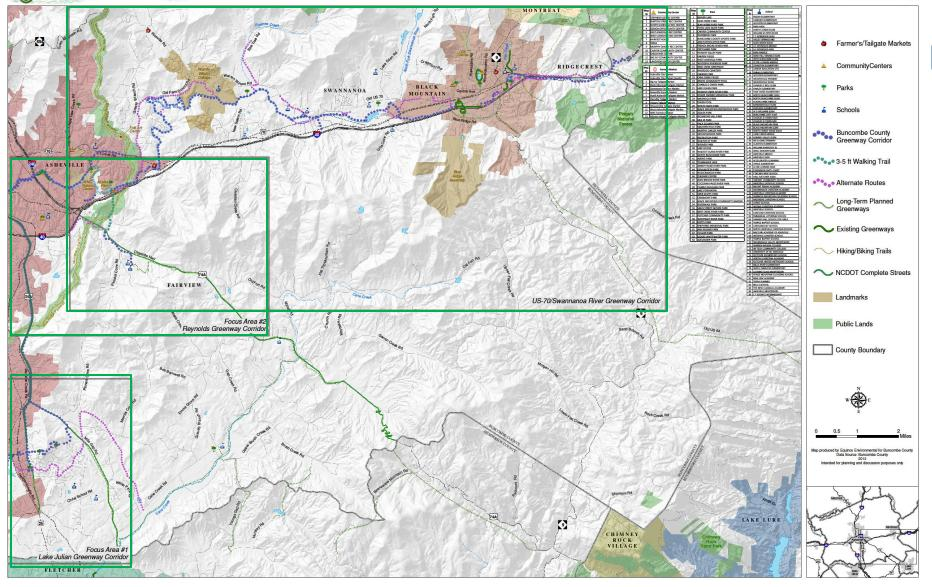
Northwest Buncombe County - DRAFT



greenways & trails master plan

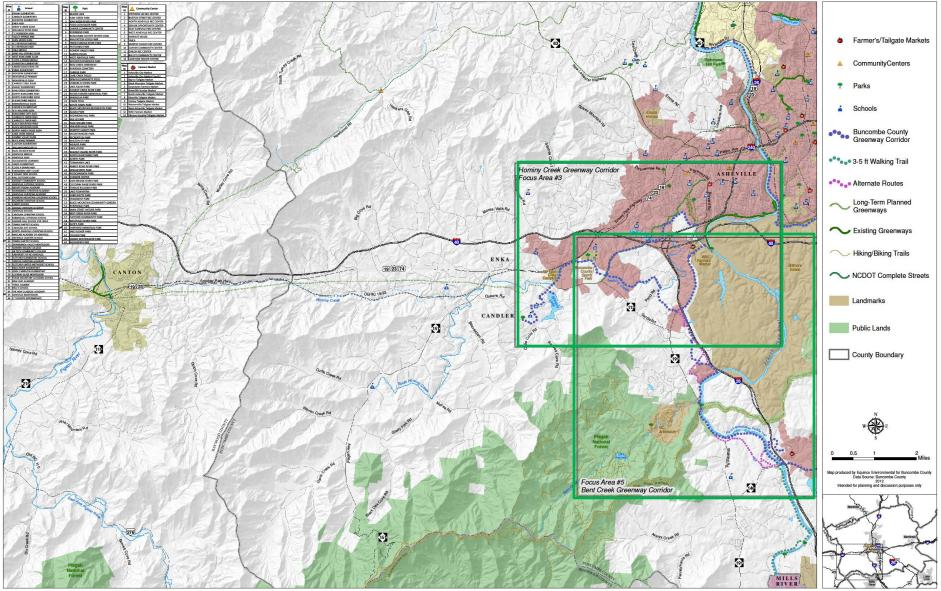
6

Southeast Buncombe County





Southwest Buncombe County



Action steps

Cultivate Existing Partnerships and Identify New Partners

Identify Strategic Grant Opportunities

Secure Local Funding Commitments

Create a Landowner Outreach Program

Pursue Conservation Through Ordinances and Alliances















Action steps

Amend Ordinances to Support Greenways

Conduct Detailed Plans for Priority Corridors

Develop Standards and Specifics for Greenways

Organize a Greenway Training Program

Evaluate Performance




Funding

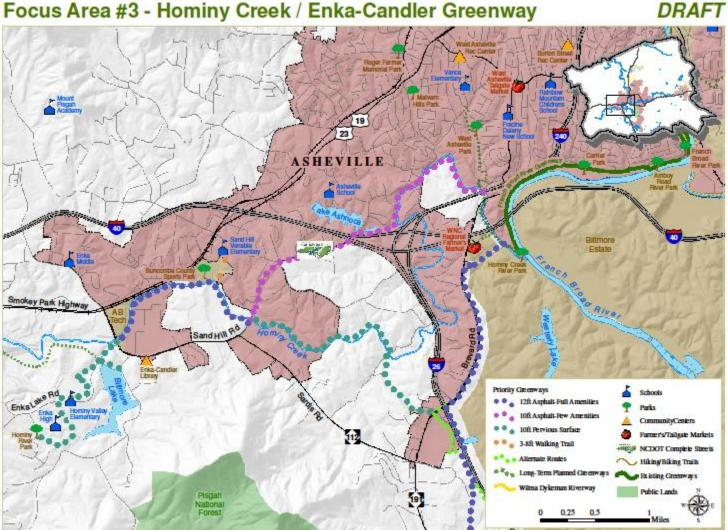
- Cost estimates are not comprehensive. They can only estimate the known costs.
- We are not "shovel ready". Additional considerations need to be made to determine the most feasible phases of the corridors where we should begin.
- Next steps will rely on guidance of the elected body and County management.





Questions and Comments





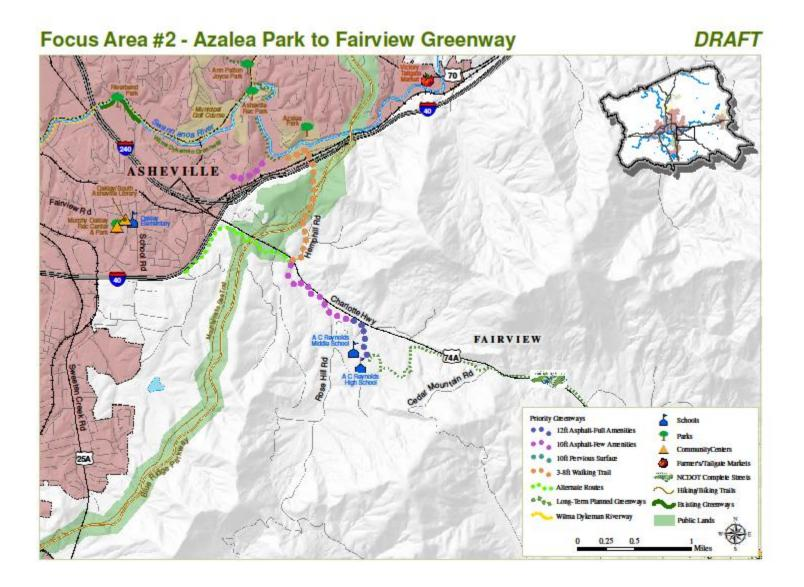
Focus Area #3 - Hominy Creek / Enka-Candler Greenway

Central Quad Here



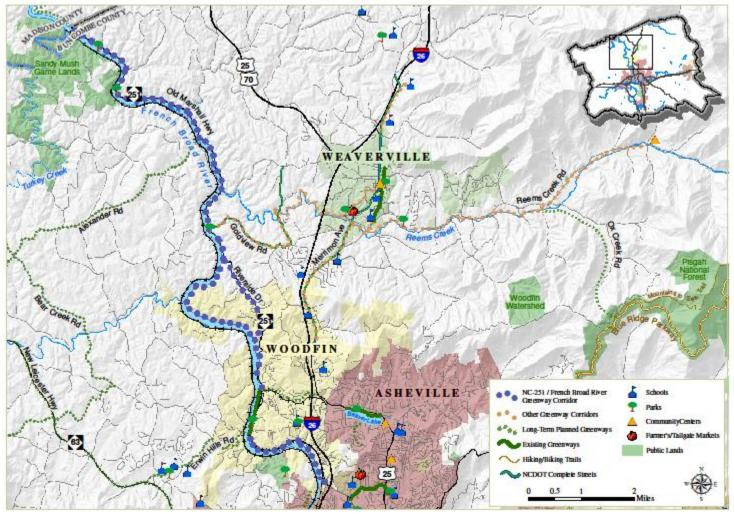
NW Quad Here

SW Quad Here



To Central Quad

Highway 251/French Broad River

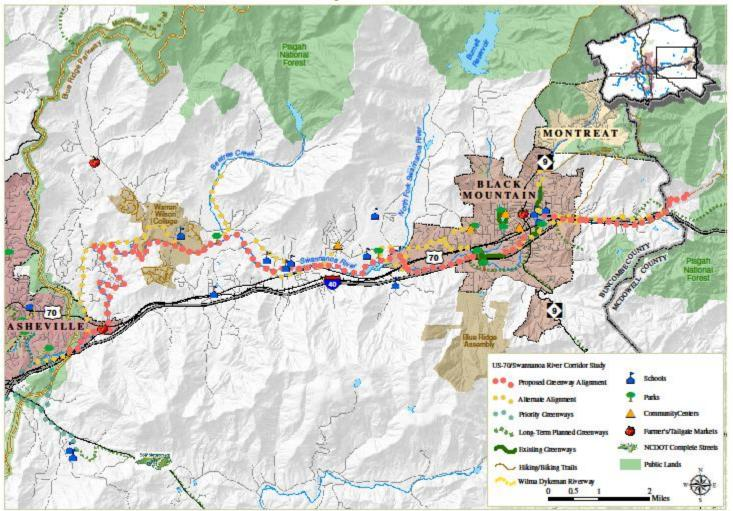


Central Quad

NW Quad Here

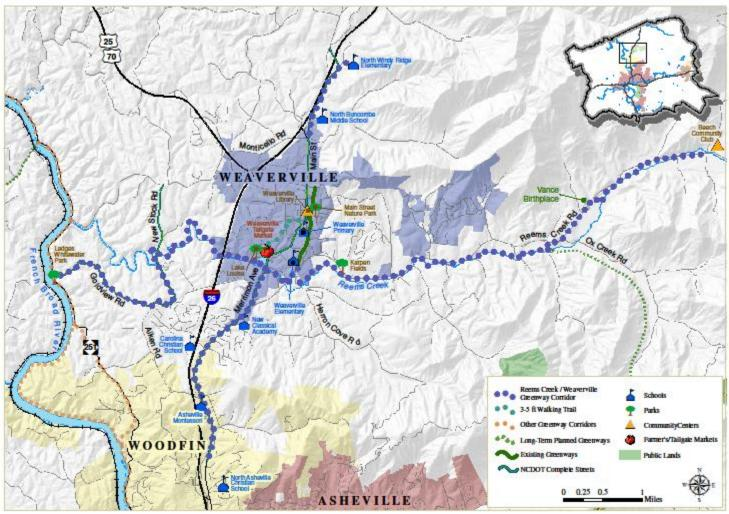
US 70 / Swannanoa River Greenway

DRAFT

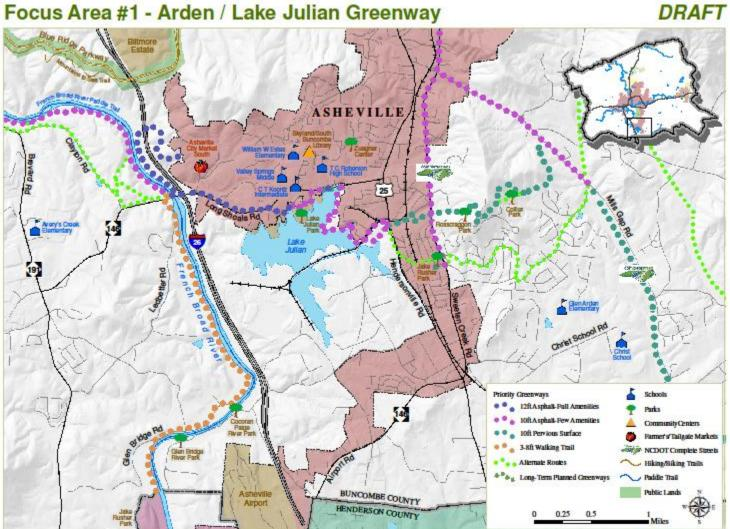




Weaverville/Reems Creek

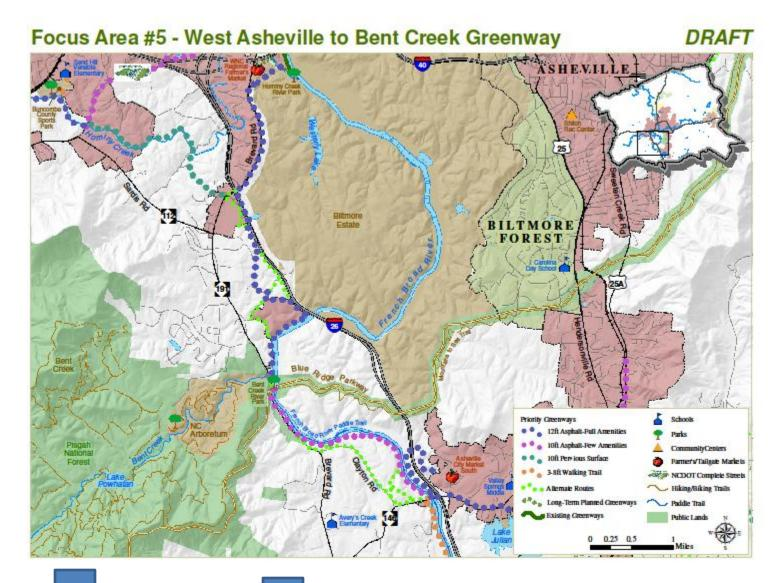


NW Quad





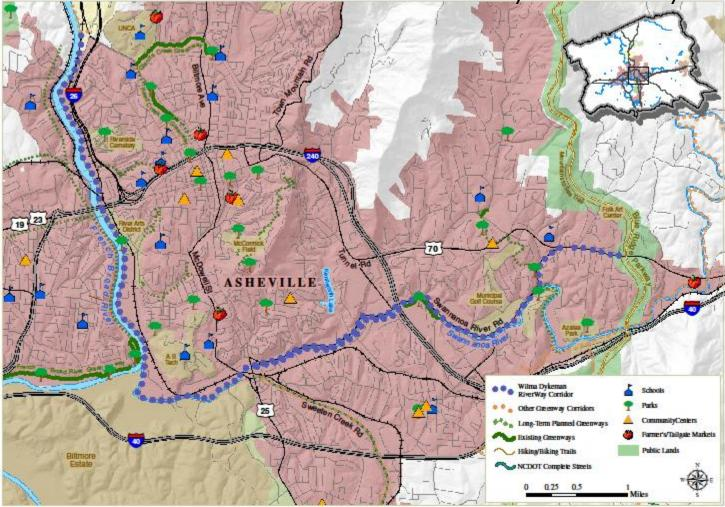
Central Quad



Central Quad

SW Quad

Wilma Dykeman Riverway Plan



Central Quad