Greenway Project Update



Greenway Project Overview



- RADTIP Connector
- 191 Corridor
- US 70 / Swannanoa River Greenway
- Woodfin / Highway 251 Greenway
- Beaverdam Creek Greenway
- Bent Creek Lake Julian Greenway
- Reems Creek Greenway
- Hominy Creek Greenway (Enka)

Prioritization



High Priority

Funding source for next phase identified, makes significant advances in greenway network through connectivity, and/or impending funding rescission.

Medium Priority

Probable funding sources known, construction would interface with larger greenway network, and/or funding rescission less than 5 years out.

Low Priority

No funding sources identified, construction costs exceed current budgetary capacity, and/or no funding rescission threat.

Current Cashflow

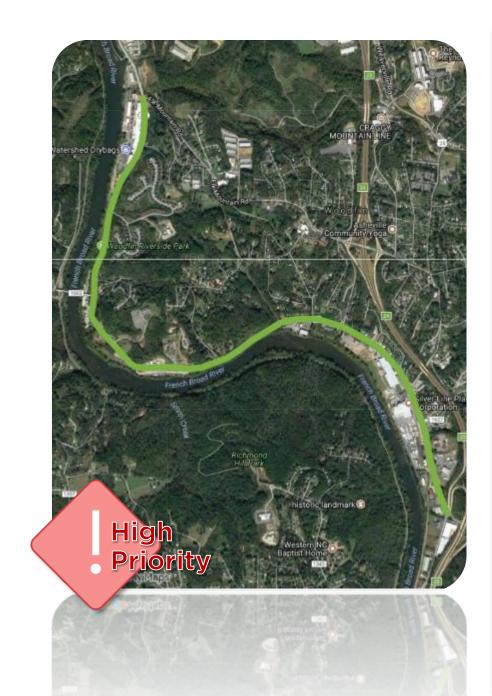


Money on hand in Greenway Contingency Fund \$1,002,849

Money contributed by the Town of Weaverville \$60,000

Money required to meet current match requirements \$1,472,000

Bounds		Riversi Road	Riverside Drive from Broadway to Elk Mountain Road			
Length		3 miles	3 miles			
Cost	Cost		\$2.5 million per mile (based on previous greenway comparisons). Does not include land acquisition.			
Time	eline	_	sechedule to be completed in 2018. ruction scheduled in 2019.			
e ct	Feasibility	Compl	ete			
Project Phase	PE/Design	Curren	tly Underway			
<u>д</u> д	Construction	Funde	Funded. Waiting for funding availability.			
Curr	Current Grant Total		\$3,660,000			
	Current County Commitment		\$732,000			
Func	ding Outlook		Project has significant funding from Woodfin bond and TDA grant.			
Knov	Known Constraints		Terrain difficulties and rail right-of-way create challenges. Additionally environmental contamination may be an issue along some of the sites.			
Knov	Known Opportunities		Landowner willingness appears to be high relative to granting greenway easements.			
Func	Funding Rescission		rs from PE/Design agreement			
ng es	STBG (Federal High NC DOT TDA		Yes			
ndii			No			
Fu			Yes			













Bounds		MSD to Merrimon Ave along Beaverdam Creek	
Length		2 miles	
Cost		\$2.5 million per mile (based on previous greenway comparisons). Does not include land acquisition.	
Time	eline	Construction scheduled in 2019.	
ct e	Feasibility	None	
Project Phase	PE/Design	No	
P.	Construction	Funded. Waiting for funding availability.	

Current Grant Total		\$2,000,000		
Currer	nt County Commitment	\$400,000		
Funding Outlook		Project has significant funding from Woodfin bond and TDA grant.		
Known Constraints		None documented.		
Knowr	n Opportunities	Landowner willingness appears to be high relative to granting greenway easements.		
Fundir	ng Rescission	10 years from construction agreement		
ling ces	STBG (Federal Highway)	Yes		
Funding Sources	NC DOT	No		
L R S	TDA	Yes		

Bounds		Riverside Drive from Broadway to Hill Street (Connecting at RADTIP)		
Approximate	Distance (Miles)	1 mile		
Cost		\$1.6 million to \$3.2 million depending on option selected (full cost of construction). Does not include land acquisition.		
Timeline		Awaiting NC DOT project commencement, estimated construction 2019 or 2020.		
e ct	Feasibility	Complete		
Project Phase	PE/Design	Funded. Waiting for funding availability		
<u> </u>	Construction	No		
Current Grant	Total	\$300,000		
Current Count	ty Commitment	\$60,000		
Funding Outlo	ook	Potential alignment with NC DOT project. NC DOT would construct, we would be required to pay 40% of materials cost.		
Known Constr	raints	Cost, environmental issues, and property ownership make constructing a greenway adjacent to the river significantly less feasible.		
Known Oppor	tunities	Realignment of I-26 and Riverside Drive create an opportunity to construct the project under agreement with NC DOT		
Funding Resc	ission	10 years from PE/Design agreement		
Funding Sources	STBG (Federal Highway)	Yes		
unc	NC DOT	Yes		
шν	TDA	Yes		









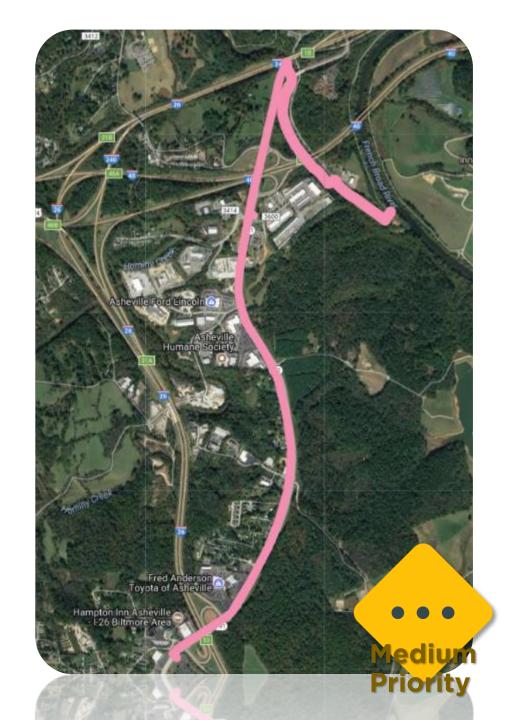
ng ok	PE/design for the first two miles within the Hominy Creek Corridor (Hominy Valley Park to Enka Intermediate)		
n aints	Environmental contamination may be an issue along some of the sites		
n tunities	Verbal agreement for access from landowner within corridor.		
ng sion	10 years from PE/Design agreement		
STBG (Fe	deral Highway)	Yes	
NC DOT		No	
ΓDA		Yes	
1	aints tunities g sion TBG (Fee	Environmental coan issue along so Verbal agreementunities Indowner within Indowner Werbal Agreementunities Indowner Werbal	

Bounds Hominy Valley Park to			Sandhill Road near Sardis Road	
Length 3.6 miles		3.6 miles		
Cost \$2.5 million per mile (k		\$2.5 million per mile (l	pased on previous greenway comparisons). Does not include land acquisition.	
Timeline Design will continue i		Design will continue in	2018. Construction is on hold pending funding source.	
+ n Feasibility		None		
Project Phase	PE/Design	Partially funded. Waiting for funding availability		
Construction No		No		
Current Grant Total			\$400,000	
Current County Commitment			\$80,000	



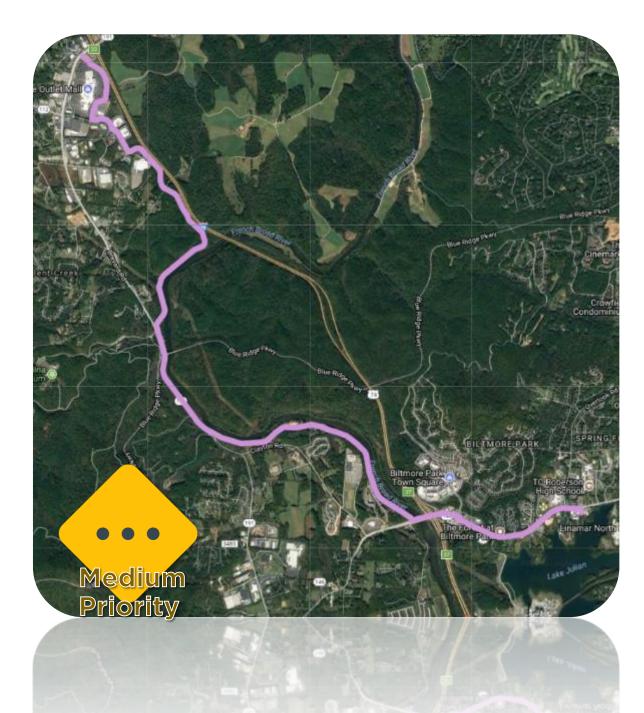


Hominy Creek Bounds (perpindicular		•	River Park to Asheville Outlets o NC 191)			
Length		3 miles				
Cost		\$5.7 million to \$6.3 million (full cost of construction based on 2016 estimate). Does not include land acquisition.				
Time	line		Design will continue in 2018. Construction is on hold pending funding source.			
e ct	Feasibility	/	Complete	9		
Project Phase	PE/Desig	n	Partially f	funded. Waiting for funding availability		
P. P.	Construct	ion	No			
Curre	ent Grant T	otal		\$400,000		
Curre	ent County	Comm	nitment	\$80,000		
Funding bety		betw	E/design funding of the first ~1 mile of the Greenway etween the farmers market and the existing Hominy reek Greenway.			
construction o section. Biltmo		ruction of on. Biltmor ot support	ies and low land availability make a traditional greenway difficult in this e Company has indicated that they ive of a greenway adjacent to their			
' ' ' ' ' ' ' ' ' ' ' ' ' ' ' ' ' ' '			egrate the sidewalk with the current work will create substantial cost savings.			
Fund	Funding Rescission			10 years from PE/Design agreement		
ng es	စ္က ဖွ STBG (Federal Highway)		lighway)	Yes		
Funding Sources	NC DOT			No		
Fu	J OS TDA			Yes		



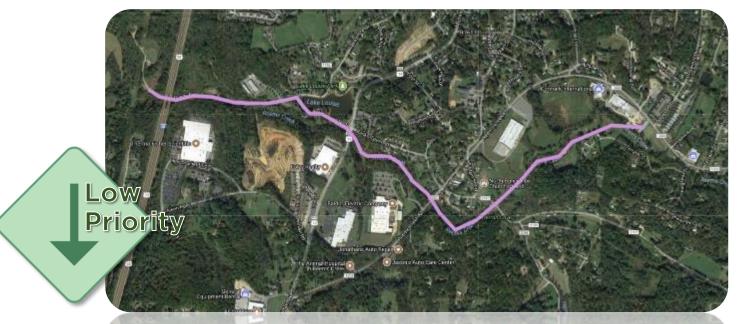


Bounds		1	Asheville Outlets to Lake Julian Park (parallel to French Broad River and NC 191)				
Length			7.3 miles				
Cost		2016 e	\$10 million (full cost of construction based on 2016 estimate). Does not include land acquisition.				
Time	line	_	Design and construction are on hold pending funding source.			e on hold pending	
ct	Fea	asibility				Со	mplete
Project Phase	PE,	/Design					No
<u> </u>	Со	nstructio	on		No		
Current Grant Total Current County Comr			nitr	ment	\$ - \$ -		
Funding Outlook		proj wou	Potential alignment with NC DOT project. NC DOT would construct, we would be required to submit 20% of materials cost.			uld construct, we	
Known Constraints		Land owner willingness. Terrain.					
Known Opportunities		Realignment of 191 creates an opportunity to construct the project under agreement with NC DOT		truct the project			
Funding Rescission		on	No		No		
DU 36	CD L	STBG (F	eder	ral	l Highway)		Yes
Funding	5	NC DO	Γ				Yes
ПH	7	TDA					Yes





RECREATION SERVICES



Bounds		Lake Louise to Karpen Fields along Reems Creek	
Length		1.9 miles	
Cost		\$2.5 million per mile (based on previous greenway comparisons). Does not include land acquisition.	
Timeline		Design will continue in 2018. Construction is on hold pending funding source.	
lase	Feasibility	Complete	
Project Phase	PE/Design	Funded. Waiting for funding availability	
Proj	Construction	No	

Current	Grant Total	\$600,000		
Current	County Commitment	\$60,000		
Funding	Outlook	None		
Known	Constraints	Terrain difficulties.		
Known	Opportunities	None documented.		
Funding	Rescission	10 years from PE/Design agreement		
STBG (Federal		Yes		
Funding Sources	NC DOT	No		
Ш (У	TDA	Yes		





Bounds John B. Le		John B. Lewis Soc	John B. Lewis Soccer Complex to Ridgecrest		
Approximate Distance (Miles) 16 miles		16 miles			
Cost \$2.5 million per		\$2.5 million per m	ille (based on previous greenway comparisons). Does not include land acquisition.		
Timeline Design and con		Design and consti	ruction are on hold pending funding source.		
Feasibility		Complete			
Project Phase	PE/Design		No		
ত Construction		No			
Current Grant Total \$-		\$-			
Current County Commitment \$-		\$-			
Funding Outlook None		None			
			nducted during the Swannanoa incorporation bid and is reflective of the political climate at estantial amount of buy-in within the community.		
Known Opportunities The Fonta Flora trail uses th		a Flora trail uses th	nis section of greenway; this connects us with potential RTP grants in the future.		
Funding Rescission			No		
ည္ မွ STBG (Federal Highway)		/)	Yes		
Funding Sources	NC DOT	NC DOT		Maybe	
Fu	TDA			Yes	

