Howell – Rezoning Map 1: Topography

Requested Zoning:

Residential District R-3

Current Zoning:

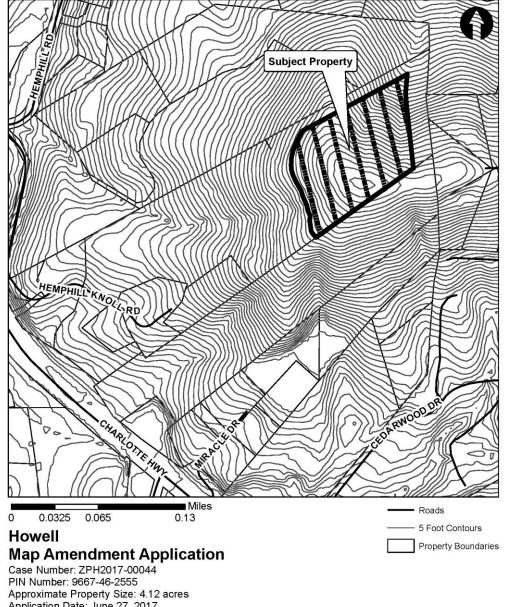
Residential District R-1

Staff Recommendation:

Approval

Planning Board Recommendation:

Denial



Application Date: June 27, 2017 PB Hearing Date: August 7, 2017

Created By: Buncombe Co. Planning

Date: 7/26/2017

Howell – Rezoning Map 2: Aerial Photo

Requested Zoning:

• Residential District R-3

Current Zoning:

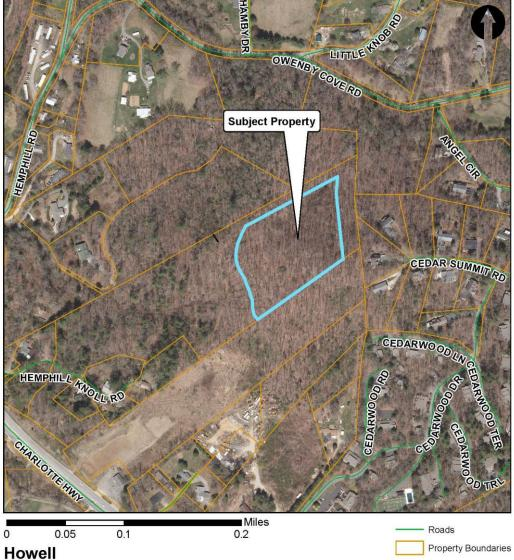
Residential District R-1

Staff Recommendation:

Approval

Planning Board Recommendation:

• Denial



Howell Map Amendment Application

Case Number: ZPH2017-00044 PIN Number: 9667-46-2555 Approximate Property Size: 4.12 acres Application Date: June 27, 2017 PB Hearing Date: August 7, 2017

Created By: Buncombe Co. Planning

Date: 7/25/2017

Howell – Rezoning Map 3: Land Use Constraints

Requested Zoning:

Residential District R-3

Current Zoning:

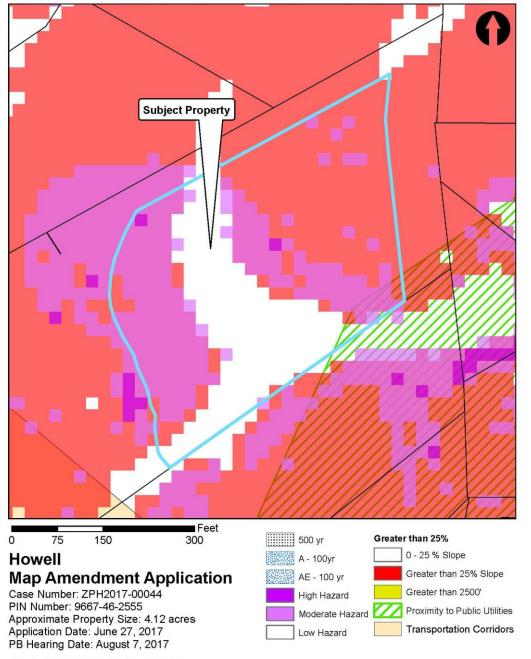
Residential District R-1

Staff Recommendation:

Approval

Planning Board Recommendation:

• Denial



Created By: Buncombe Co. Planning

Date: 7/25/2017

Howell – Rezoning *Map 4: Zoning*

Requested Zoning:

Residential District R-3

Current Zoning:

Residential District R-1

Staff Recommendation:

Approval

Planning Board Recommendation:

Denial

