# Duke Energy – Rezoning Map 1: Topography

### Requested Zoning:

Employment (EMP)

### **Current Zoning:**

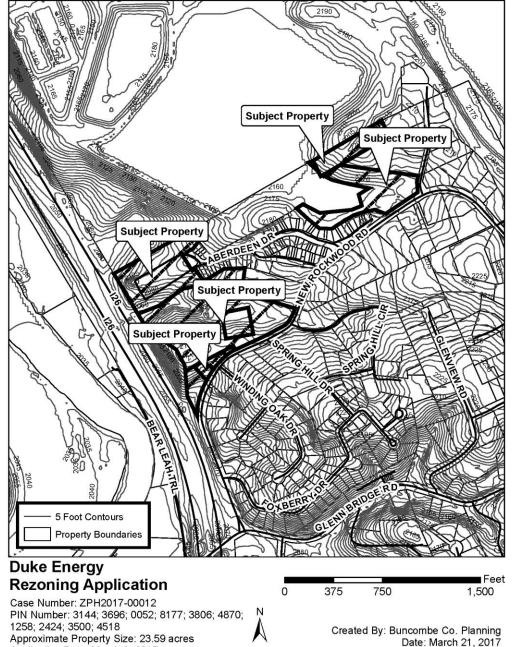
Residential District (R-3)

### Staff Recommendation:

Approval

Planning Board Recommendation:

Approval



Approximate Property Size: 23.59 acre
Application Date: March 3, 2017
PB Hearing Date: April 3, 2017

## **Duke Energy – Rezoning** Map 2: Aerial Photo

### Requested Zoning:

Employment (EMP)

### **Current Zoning:**

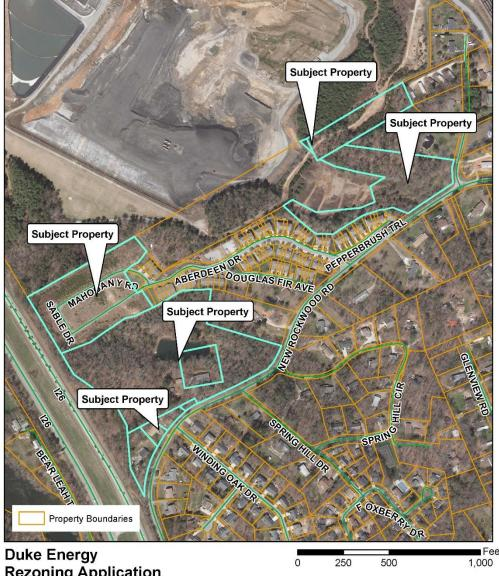
• Residential District (R-3)

#### Staff Recommendation:

Approval

**Planning Board Recommendation:** 

Approval



## **Rezoning Application**

Case Number: ZPH2017-00012 PIN Number: 3144; 3696; 0052; 8177; 3806; 4870; 1258; 2424; 3500; 4518 Approximate Property Size: 23.59 acres Application Date: March 3, 2017 PB Hearing Date: April 3, 2017



Created By: Buncombe Co. Planning Date: March 21, 2017

# Duke Energy – Rezoning Map 3: Land Use Constraints

### Requested Zoning:

Employment (EMP)

### **Current Zoning:**

• Residential District (R-3)

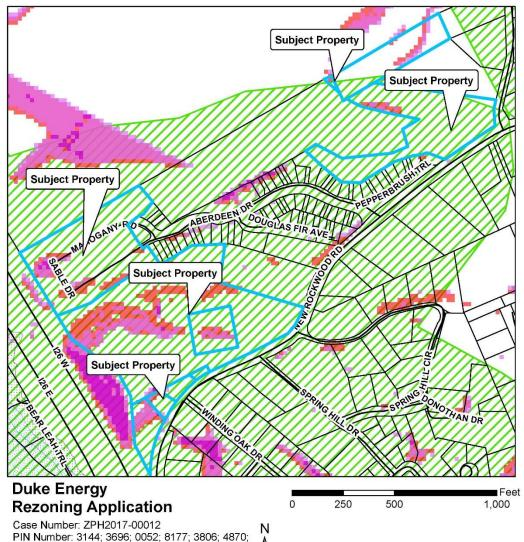
#### Staff Recommendation:

Approval

Planning Board Recommendation:

Approval





Created By: Buncombe Co. Planning

Date: March 21, 2017

1258; 2424; 3500; 4518

Approximate Property Size: 23.59 acres

Application Date: March 3, 2017 PB Hearing Date: April 3, 2017

# Duke Energy – Rezoning Map 4: Zoning

### Requested Zoning:

Employment (EMP)

### **Current Zoning:**

• Residential District (R-3)

#### Staff Recommendation:

Approval

Planning Board Recommendation:

Approval

