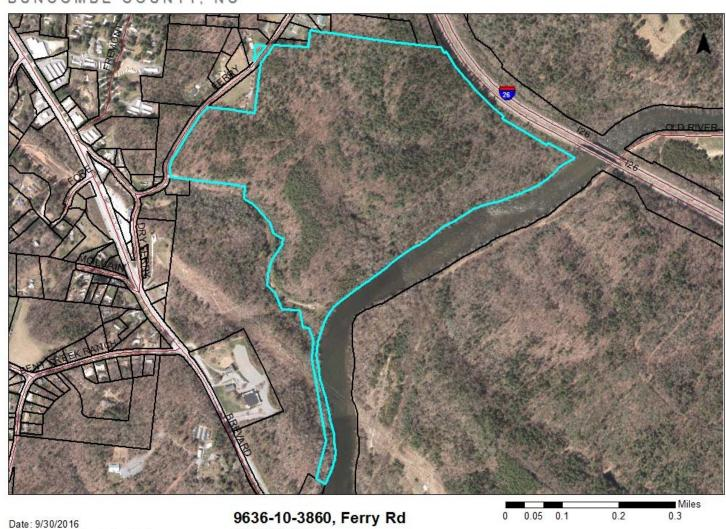
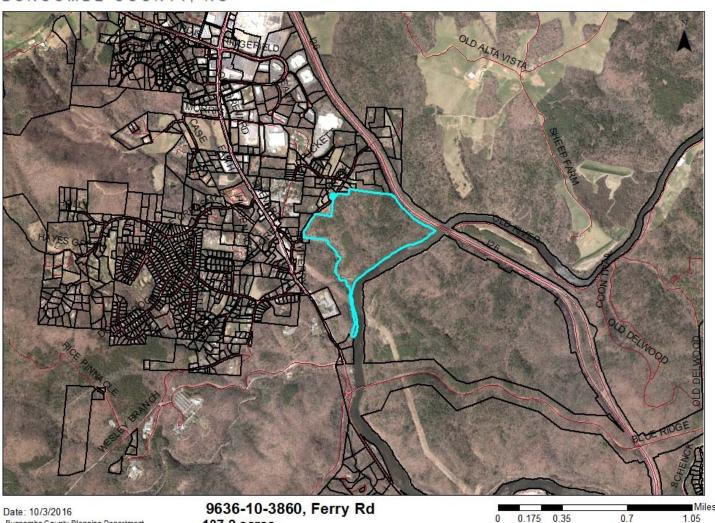
Ferry Road 137.21 acres \$6.8 Million



Buncombe County Planning Department

137.2 acres

Aerial of Ferry Road



Buncombe County Planning Department

137.2 acres

32 Compton Drive

2.08 acres

\$915,000



Date: 9/30/2016

Buncombe County Planning Department

9629-41-6876, 32 Compton Dr 2.08 acres

Aerial of 32 Compton Drive

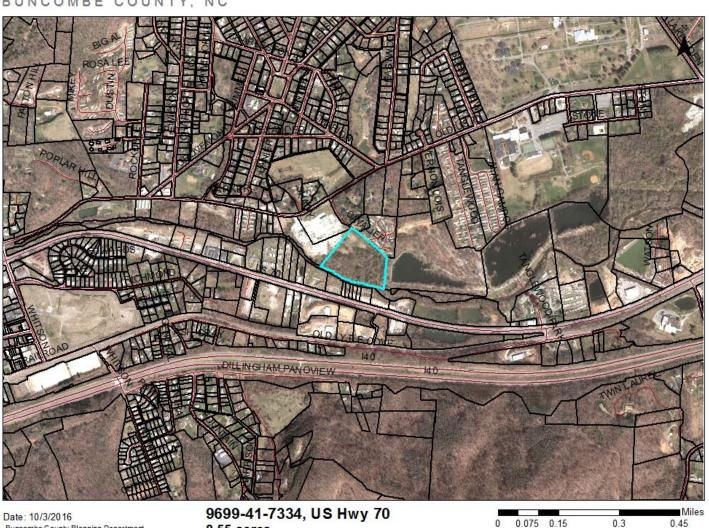


2.08 acres

US Highway 70 8.55 acres \$61,900



Aerial of US Highway 70



Buncombe County Planning Department

9699-41-7334, US Hwy 70 8.55 acres

0 0.075 0.15

108 Smokemont Drive

.95 acres

\$44,100



Aerial of 108 Smokemont Drive



Date: 10/3/2016 Buncombe County Planning Department 9613-98-6240, 108 Smokemont Dr 0.95 acres

0 0.075 0.15 0.3 0.45

1322 Double Knob Drive

1.17 acres

\$46,500

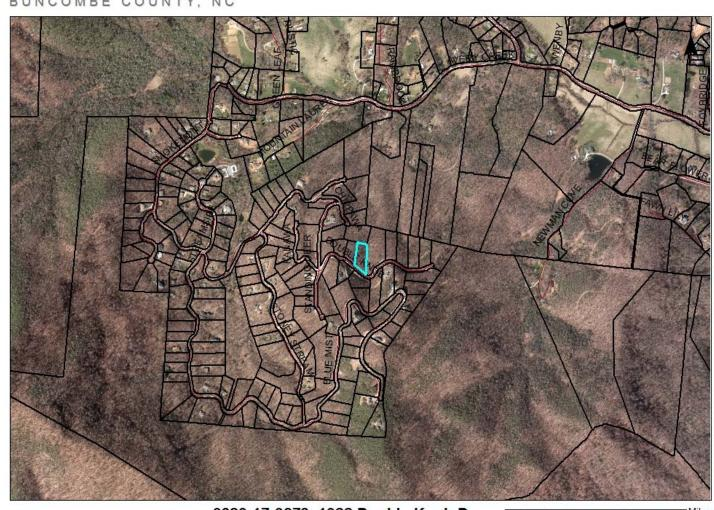


Date: 9/30/2016

Buncombe County Planning Department

9623-17-9878, 1322 Double Knob Dr 0 37.5 75 1.17 acres

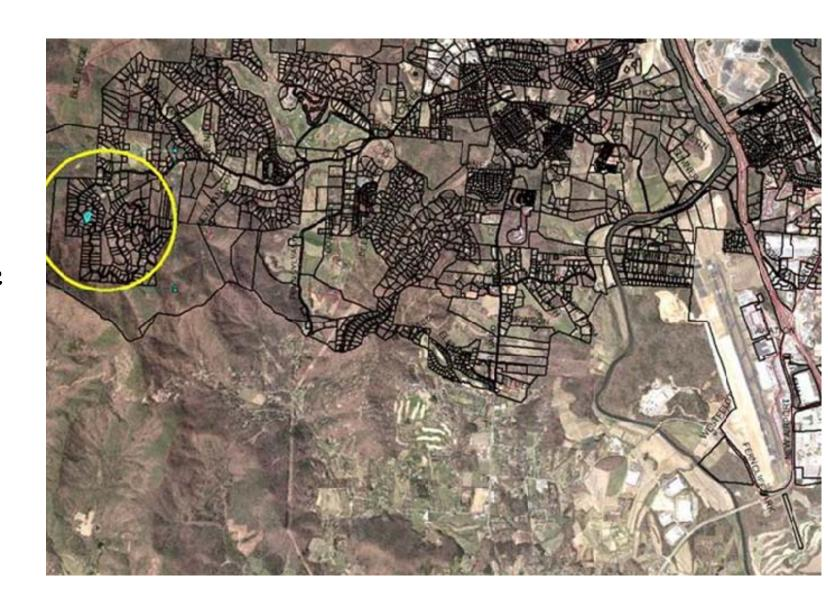
Aerial of 1322 Double Knob Drive



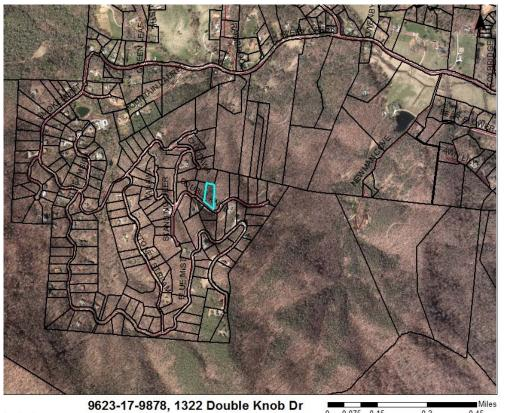
Date: 10/3/2016 Buncombe County Planning Department 9623-17-9878, 1322 Double Knob Dr 1.17 acres

0 0.075 0.15

Aerial of 1322 Double Knob Drive



1322 Double Knob Drive



1.17 acres



108 Smokemont Drive



9613-98-6240, 108 Smokemont Dr 0.95 acres

0 0.075 0.15 0.45